





ASX: GTR & GTRO

OTC: GTRIF

8 November 2022


# STRONG DRILLING RESULTS AT THOR WITH NEW ROLL FRONT TREND DISCOVERED – DRILLING NOW STARTED AT ODIN PROSPECT

## **Highlights**

- 70-hole drill program at Thor completed, 34,010 feet drilled.
- Discovered new projected roll front trend of 1.39 miles for increased total of 4.85 miles.
- 50% (35) of the holes met grade and GT¹ cutoff, with an average GT of 0.65
- New mineralised trend found within lease Section 29 with best hole a strong GT of 2.55<sup>2</sup>
- Mineralisation conducive to ISR recovery with water table 100-200 ft above host sands.
- Two drill rigs have now commenced operations at the Odin claims as part of the ~65-hole program to target redox trends at the Odin, Loki, Teebo, and Wicket East claim groups.

GTI Energy Ltd (**GTI** or **Company**) is pleased to advise that two mud rotary drill rigs have now completed 70 holes, for 34,010-feet (10,366 metres), of its planned ~100,000-foot drill program in Wyoming's Great Divide Basin. Drilling is completed at the Thor prospect where a total of 34,010 feet (10,366 metres) was drilled for 70 completed holes (**Figure 2**).

FIGURE 1. MUD ROTARY DRILL RIG OPERATING, THOR ISR URANIUM PROSPECT, GDB WYOMING.



<sup>&</sup>lt;sup>1</sup> Grade Thickness

<sup>&</sup>lt;sup>2</sup> ASX release form 19 October 2022



#### THOR DRILLING BACKGROUND & RESULTS TO DATE

Drilling has been completed at the Thor prospect (**Thor**), located adjacent to Ur-Energy Inc's (**URE**) 18Mlb Lost Creek deposit and operating ISR uranium processing plant<sup>2</sup>. Exploration at Thor previously identified mineralisation with economic potential based on widths, grades and depth of mineralisation (ASX release 29 March 2022)<sup>3</sup>. An initial 100-hole (~50,000 ft) drilling campaign was completed at Thor between November 2021 and March 2022. As part of GTI's 2022 100,000-foot drill program, a 70-hole follow-up campaign was planned to target extents of approximately 2 miles of mineralised uranium roll fronts at the Thor Project.

Seventy holes have been completed at Thor, marking the end of the follow-up drilling program. Drilling was focused in the north-east of Thor, including fresh ground at State Section 29 & 20 leases (Figures 2 & 4).

70 holes were completed at Thor for a total of 34,010 feet (10,366 metres) of drilling (**Figures 2 & 3**). Typical economically viable ISR grade and GT cut-offs are: 0.02% (200ppm)  $U_3O_8$  and 0.2GT i.e., 10 ft (3 m) @ .02% (200ppm)  $U_3O_8$ . Initial results (**Tables 1 & 2**) are observed as follows:

- 35 of 70 holes met both grade and GT cutoff with an average of 0.65 GT
- 23 of the remaining holes met grade cutoff but not GT, 8 had trace mineral & 4 were barren

**Executive Director Bruce Lane commented** "This round of drilling at Thor has confirmed our belief that the project has significant potential to deliver a viable ISR uranium resource. Results have both met and exceeded our expectation, especially given the new and strongly mineralised trend encountered within our Section 29 state lease. The mineralisation identified shows real potential for ISR development and we are now well positioned to deliver a maiden resource estimate report on the Thor project in Q1 of next year. I look forward to continued exploration success at the Odin, Wicket East, Teebo and Loki prospects over the coming weeks leading up to Christmas."

ASX.RIO) US\$117bn Mcap
Sweetwater Mill

-107.8\*

-107.7\*

Great Divide Basin Lagra
Sweetwater Mill

-107.8\*

-107.7\*

-107.7\*

Great Divide Basin Lagra
Sweetwater Mill

-107.8\*

-107.7\*

-107.7\*

-107.7\*

-107.7\*

-107.7\*

-107.8\*

-107.7\*

-107.7\*

-107.7\*

-107.8\*

-107.7\*

-107.8\*

-107.7\*

-107.8\*

-107.7\*

-107.8\*

-107.7\*

-107.8\*

-107.7\*

-107.8\*

-107.7\*

-107.8\*

-107.7\*

-107.8\*

-107.7\*

-107.8\*

-107.7\*

-107.8\*

-107.7\*

-107.8\*

-107.7\*

-107.8\*

-107.7\*

-107.8\*

-107.7\*

-107.8\*

-107.7\*

-107.8\*

-107.7\*

-107.8\*

-107.7\*

-107.8\*

-107.7\*

-107.8\*

-107.7\*

-107.8\*

-107.7\*

-107.8\*

-107.7\*

-107.8\*

-107.7\*

-107.8\*

-107.7\*

-107.8\*

-107.7\*

-107.8\*

-107.7\*

-107.8\*

-107.7\*

-107.8\*

-107.8\*

-107.8\*

-107.8\*

-107.8\*

-107.8\*

-107.8\*

-107.8\*

-107.8\*

-107.8\*

-107.8\*

-107.8\*

-107.8\*

-107.8\*

-107.8\*

-107.8\*

-107.8\*

-107.8\*

-107.8\*

-107.8\*

-107.8\*

-107.8\*

-107.8\*

-107.8\*

-107.8\*

-107.8\*

-107.8\*

-107.8\*

-107.8\*

-107.8\*

-107.8\*

-107.8\*

-107.8\*

-107.8\*

-107.8\*

-107.8\*

-107.8\*

-107.8\*

-107.8\*

-107.8\*

-107.8\*

-107.8\*

-107.8\*

-107.8\*

-107.8\*

-107.8\*

-107.8\*

-107.8\*

-107.8\*

-107.8\*

-107.8\*

-107.8\*

-107.8\*

-107.8\*

-107.8\*

-107.8\*

-107.8\*

-107.8\*

-107.8\*

-107.8\*

-107.8\*

-107.8\*

-107.8\*

-107.8\*

-107.8\*

-107.8\*

-107.8\*

-107.8\*

-107.8\*

-107.8\*

-107.8\*

-107.8\*

-107.8\*

-107.8\*

-107.8\*

-107.8\*

-107.8\*

-107.8\*

-107.8\*

-107.8\*

-107.8\*

-107.8\*

-107.8\*

-107.8\*

-107.8\*

-107.8\*

-107.8\*

-107.8\*

-107.8\*

-107.8\*

-107.8\*

-107.8\*

-107.8\*

-107.8\*

-107.8\*

-107.8\*

-107.8\*

-107.8\*

-107.8\*

-107.8\*

-107.8\*

-107.8\*

-107.8\*

-107.8\*

-107.8\*

-107.8\*

-107.8\*

-107.8\*

-107.8\*

-107.8\*

-107.8\*

-107.8\*

-107.8\*

-107.8\*

-107.8\*

-107.8\*

-107.8\*

-107.8\*

-107.8\*

-107.8\*

-107.8\*

-107.8\*

-107.8\*

-107.8\*

-107.8\*

-107.8\*

-107.8\*

-107.8\*

-107.8\*

-107.8\*

-107.8\*

-107.8\*

-107.8\*

-107.8\*

-107.8\*

-107.8\*

-107.8\*

-107.8\*

-107.8\*

-107.8\*

-107.8\*

-107.8\*

-107.8\*

-107.8\*

-107.8\*

-107.8\*

-107.8\*

-107.8\*

-107.

FIGURE 2. GDB WYOMING ISR URANIUM PROJECTS. PLANNED EXPLORATION DRILLING AREAS

<sup>&</sup>lt;sup>3</sup> Typical economically viable ISR grade & GT cut-offs are: 0.02% (200ppm) U<sub>3</sub>O<sub>8</sub> & 0.2GT i.e., 10 ft (3m) @ 0.02% (200ppm) U<sub>3</sub>O<sub>8</sub>

**TABLE 1. THOR DRILLING PRELIMINARY RESULTS** 

|          |              | 11101 511   |             | t - Great Dive     |                |            |                        |        |              |
|----------|--------------|-------------|-------------|--------------------|----------------|------------|------------------------|--------|--------------|
|          |              | Total Depth | Total Depth | 100 00 000 700 000 | Depth to       | ,          | Grade                  |        |              |
| Hole ID  | Date Drilled | Drilled     | Logged      | Depth to Top       | Bottom         | Thickness  | <b>%</b> eU30 <b>8</b> | GT     | Total Hole G |
| 3R-2001  | 9/12/2022    | 360         | 360         | 213                | 219.5          | 6.5        | 0.031                  |        | 0            |
| 3R-2002  | 9/12/2022    | 360         | 360         | 238<br>215         | 240.5<br>225.5 | 2.5        | 0.033                  |        | 0            |
| DR-2002  | 9/12/2022    | 300         | 300         | 231                | 23.5           | 5          | 0.032                  |        |              |
|          |              |             |             | 240.5              | 241.5          | 1          | 0.023                  |        |              |
|          |              |             |             | 246.5              | 255            | 8.5        | 0.045                  | 0.38   |              |
| BR-2003  | 9/13/2022    | 400         | 400         | 241                | 247            | 6          | 0.026                  | 0.16   | C            |
|          |              |             |             | 249.5              | 251            | 1.5        | 0.033                  | 0.05   |              |
|          |              |             |             | 287.5              | 290            | 2.5        | 0.042                  | 0.11   |              |
| BR-2004  | 9/12/2022    | 360         | 360         | 264.5              | 267            | 2.5        | 0.021                  | 0.05   | (            |
| BR-2005  | 9/14/2022    | 360         | 360         | 307.5<br>283.5     | 309.5<br>285.5 | 2          | 0.029                  |        | (            |
| DIX-2003 | 3/ 14/2022   | 300         | 300         | 297                | 300.5          | 3.5        | 0.023                  |        |              |
| BR-2006  | 9/13/2022    | 360         | 359         | 186                | 187            | 0.0        |                        | TRACE  |              |
|          |              |             |             | 204                | 211            |            |                        | TRACE  |              |
| BR-2007  | 9/12/2022    | 360         | 360         | 186                | 190            | 4          | 0.024                  | 0.10   | C            |
|          |              |             |             | 198.5              | 199            | 0.5        | 0.022                  |        |              |
|          |              |             |             | 208                | 210.5          | 2.5        | 0.023                  |        |              |
| DD 2000  | 0444         |             |             | 220                | 221            | 1          | 0.022                  |        | -            |
| BR-2008  | 9/13/2022    | 360         | 360         | 191                | 194            | 3          | 0.023                  |        | С            |
|          |              |             |             | 195.5<br>203       | 202            | 6.5<br>2.5 | 0.031                  | 0.20   |              |
|          |              |             |             | 203                | 205.5          | 2.5        | 0.031                  | 0.08   |              |
|          |              |             |             | 206.5              | 218            | 11.5       | 0.021                  | 0.03   |              |
| BR-2009  | 9/14/2022    | 400         | 400         | 185.5              | 193            | 7.5        | 0.032                  | 0.24   | 0            |
|          |              |             |             | 199                | 205.5          | 6.5        | 0.028                  | 0.18   |              |
|          |              |             |             | 211                | 213            | 2          | 0.022                  | 0.04   |              |
| BR-2010  | 9/19/2022    | 500         | 500         | 292                | 296            | 4          | 0.037                  | 0.15   | 0            |
|          |              |             |             | 312                | 316            | 4          | 0.027                  | 0.11   |              |
|          |              |             |             | 363.5              | 364            | 0.5        | 0.021                  | 0.01   |              |
| BR-2011  | 9/20/2022    | 500         | 500         | 438<br>66          | 446.5<br>67    | 8.5        | 0.037                  | 0.32   | 0            |
| DR-2011  | 9/20/2022    | 500         | 500         | 319.5              | 321.5          | 2          | 0.021                  |        |              |
|          |              |             |             | 354.5              | 360.5          | 6          | 0.022                  | 0.25   |              |
|          |              |             |             | 366                | 367            | 1          | 0.022                  |        |              |
|          |              |             |             | 372                | 374            | 2          | 0.023                  | 0.05   |              |
|          |              |             |             | 392                | 393.5          | 1.5        | 0.021                  | 0.03   |              |
|          |              |             |             | 417                | 417.5          | 0.5        | 0.021                  | 0.01   |              |
|          |              |             |             | 435.5              | 441            | 5.5        | 0.036                  |        |              |
| BR-2012  | 9/20/2022    | 500         | 500         | 285.5              | 289.5          | 4          | 0.071                  | 0.28   |              |
|          |              |             |             | 295                | 296.5          | 1.5        | 0.028                  |        |              |
|          |              |             |             | 356<br>357         | 356.5<br>360   | 0.5        | 0.02                   |        |              |
|          |              |             |             | 370                | 370.5          | 0.5        | 0.02                   |        |              |
| BR-2013  | 9/14/2022    | 500         | 500         | 309                | 312            | 3          |                        | TRACE  |              |
|          |              |             |             | 436.5              | 437.5          | 1          |                        | TRACE  |              |
| BR-2014  | 9/15/2022    | 500         | 500         | 440                | 448.5          | 8.5        | 0.031                  |        | C            |
| BR-2015  | 9/16/2022    | 500         | 500         | 332                | 337            | 5          | 0.035                  |        | 0            |
|          |              |             |             | 438.5              | 441.5          | 3          | 0.028                  |        |              |
| DD 4045  | 0//          |             |             | 443                | 448            | 5          | 0.025                  |        |              |
| BR-2016  | 9/16/2022    | 1000        | 1000        | 050                | 200            |            | 0.004                  | BARREN |              |
| BR-2017  | 9/19/2022    | 1000        | 1000        | 256<br>356         | 260<br>357     | 4          | 0.024                  |        | С            |
| BR-2018  | 9/20/2022    | 500         | 500         | 154.5              | 155.5          | 1          |                        | TRACE  |              |
| BR-2019  | 9/21/2022    | 500         | 500         | 356                | 358.5          | 2.5        | 0.024                  |        | C            |
|          |              |             |             | 459                | 461.5          | 2.5        | 0.023                  |        |              |
| BR-2020  | 9/21/2022    | 1000        | 1000        |                    |                |            |                        | BARREN |              |
| BR-2021  | 9/22/2021    | 500         | 500         | 298                | 300            | 2          | 0.032                  |        | C            |
|          |              |             |             | 314                | 315.5          | 1.5        | 0.023                  |        |              |
|          |              |             |             | 328                | 337            | 9          | 0.035                  |        |              |
| BR-2022  | 9/23/2022    | 500         | 500         | 205.5              | 200            | 2.5        |                        | BARREN | -            |
| BR-2023  | 9/28/2022    | 500         | 500         | 295.5              | 298            | 2.5        | 0.036                  |        | (            |
|          |              |             |             | 360<br>479.5       | 367<br>484     | 7<br>4.5   | 0.031                  |        |              |
|          |              |             |             | 479.5              | 484            | 1.5        | 0.04                   |        |              |
| BR-2024  | 9/22/2022    | 500         | 500         | 123                | 129            | 6          |                        | TRACE  |              |
|          |              |             |             | 365.5              | 372            | 6.5        |                        | TRACE  |              |
|          |              |             |             | 429                | 434.5          | 5.5        |                        | TRACE  |              |

TABLE 1. (CONT.) THOR DRILLING PRELIMINARY RESULTS

| Hole ID                | Date Drilled | Total Depth<br>Drilled | Total Depth<br>Logged | Depth to Top | Depth to<br>Bottom | Thickne ss | Grade<br>%eU308 | GT     | Total Hole G |
|------------------------|--------------|------------------------|-----------------------|--------------|--------------------|------------|-----------------|--------|--------------|
| 3R-2025                | 9/23/2022    | 500                    | 500                   | 295.5        | 297                | 1.5        | 0.022           | 0.03   | 0.           |
|                        | 5.1.2.1.2.2  |                        |                       | 327          | 328.5              | 1.5        | 0.021           | 0.03   | •            |
|                        |              |                        |                       | 405          | 406.5              | 1.5        | 0.025           | 0.04   |              |
|                        |              |                        |                       | 438.5        | 441                | 2.5        | 0.035           | 0.09   |              |
| 3R-2026                | 9/26/2022    | 500                    | 500                   | 421          | 439.5              | 18.5       | 0.087           | 1.61   | 1            |
| 717 2020               | 3/20/2022    | 000                    | 000                   | 484          | 485.5              | 1.5        | 0.007           | 0.03   | <b>'</b>     |
| R-2027                 | 9/23/2022    | 500                    | 500                   | 304          | 305.5              | 1.5        |                 | TRACE  |              |
| BR-2028                | 9/26/2022    | 500                    | 500                   | 290          | 293                | 3          | 0.010           | 0.09   | 0            |
| DR-2020                | 9/26/2022    | 500                    | 500                   |              |                    |            |                 |        | ·            |
|                        |              |                        |                       | 321          | 324.5              | 3.5        | 0.033           | 0.12   |              |
|                        |              |                        |                       | 325          | 331                | 6          | 0.056           | 0.34   |              |
|                        |              |                        |                       | 345          | 347.5              | 2.5        | 0.032           | 0.08   |              |
|                        |              |                        |                       | 485          | 488.5              | 3.5        | 0.027           | 0.09   |              |
| 3R-2029                | 9/27/2022    | 500                    | 500                   | 410          | 412.5              | 2.5        | 0.028           | 0.07   | 0            |
| 3R-2030                | 9/27/2022    | 500                    | 500                   | 326          | 329.5              | 3.5        | 0.041           | 0.14   | 1            |
|                        |              |                        |                       | 337.5        | 339                | 1.5        | 0.023           | 0.03   |              |
|                        |              |                        |                       | 343          | 362                | 19         | 0.048           | 0.91   |              |
| 3R-2031                | 9/29/2022    | 500                    | 500                   | 289          | 289.5              | 0.5        | 0.023           | 0.01   | 0            |
|                        |              |                        |                       | 433          | 434                | 1          | 0.022           | 0.02   |              |
| 3R-2032                | 9/29/2022    | 510                    | 510                   | 269.5        | 276.5              | 7          | 0.029           | 0.20   | 0            |
|                        | 5,25,2022    | 0.10                   | 0.10                  | 282.5        | 284.5              | 2          | 0.023           | 0.07   |              |
|                        |              |                        |                       | 351.5        | 357.5              | 6          | 0.034           | 0.20   |              |
|                        |              |                        |                       | 360.5        | 365                | 4.5        | 0.034           | 0.20   |              |
|                        |              |                        |                       |              |                    |            |                 |        |              |
| DD 0000                |              |                        |                       | 373          | 375                | 2          | 0.039           | 0.08   |              |
| BR-2033                | 9/29/2022    | 520                    | 520                   | 294.5        | 296.5              | 2          | 0.026           | 0.05   | 0            |
|                        |              |                        |                       | 426.5        | 427.5              | 1          | 0.023           | 0.02   |              |
| BR-2034                | 10/13/2022   | 520                    | 520                   | 252          | 260                | 8          | 0.031           | 0.25   | 0            |
|                        |              |                        |                       | 301.5        | 306.5              | 5          | 0.038           | 0.19   |              |
|                        |              |                        |                       | 308          | 312                | 4          | 0.031           | 0.12   |              |
|                        |              |                        |                       | 320          | 324                | 4          | 0.027           | 0.11   |              |
|                        |              |                        |                       | 343          | 345                | 2          | 0.029           | 0.06   |              |
| BR-2035                | 9/30/2022    | 500                    | 500                   | 347.5        | 350                | 2.5        | 0.022           | 0.06   | 0            |
| BR-2036                | 10/10/2022   | 500                    | 500                   | 294          | 294.5              | 0.5        | 0.024           | 0.02   | 0            |
| BR-2037                | 10/11/2022   | 500                    | 500                   | 283.5        | 287                | 3.5        | 0.043           | 0.15   | 0            |
| DR-2031                | 10/11/2022   | 500                    | 500                   |              |                    |            |                 |        |              |
|                        |              |                        |                       | 293          | 298.5              | 5.5        | 0.038           | 0.21   |              |
| BR-2038                | 10/12/2022   | 500                    | 500                   | 308          | 311                | 3          | 0.023           | 0.07   | 1            |
|                        |              |                        |                       | 313.5        | 333                | 19.5       | 0.052           | 1.01   |              |
| BR-2039                | 10/14/2022   | 500                    | 500                   |              |                    |            |                 | BARREN |              |
| BR-2040                | 10/17/2022   | 500                    | 500                   | 283          | 284                | 1          | 0.011           | TRACE  |              |
|                        |              |                        |                       | 357          | 360                | 3          | 0.013           | TRACE  |              |
|                        |              |                        |                       | 368          | 369.5              | 1.5        | 0.011           | TRACE  |              |
| BR-2041                | 10/14/2022   | 500                    | 500                   | 270          | 272                | 2          | 0.034           | 0.07   | 2            |
|                        |              |                        |                       | 282          | 291                | 9          | 0.06            | 0.54   |              |
|                        |              |                        |                       | 308.5        | 311.5              | 3          | 0.057           | 0.17   |              |
|                        |              |                        |                       |              | 315.5              | 2.5        | 0.045           | 0.17   |              |
|                        |              |                        |                       | 313          |                    |            |                 |        |              |
|                        |              |                        |                       | 322          | 343                | 21         | 0.033           | 0.69   |              |
|                        |              |                        |                       | 354          | 366                | 12         | 0.035           | 0.42   |              |
|                        |              |                        |                       | 370          | 374                | 4          | 0.029           | 0.12   |              |
|                        |              |                        |                       | 380.5        | 385                | 4.5        | 0.024           | 0.11   |              |
|                        |              |                        |                       | 368.5        | 371                | 2.5        | 0.021           | 0.05   |              |
|                        |              |                        |                       | 473.5        | 477.5              | 4          | 0.024           | 0.10   |              |
|                        |              |                        |                       | 484.5        | 488                | 3.5        | 0.023           | 0.08   |              |
|                        |              |                        |                       | 490          | 493.5              | 3.5        | 0.027           | 0.09   |              |
| BR-2042                | 10/17/2022   | 520                    | 520                   | 298          | 302                | 4          | 0.034           | 0.14   | 0            |
|                        |              |                        | -10                   | 315.5        | 324.5              | 9          | 0.048           | 0.43   |              |
|                        |              |                        |                       | 344.5        | 345                | 0.5        | 0.027           | 0.01   |              |
| BR-2043                | 10/17/2022   | 500                    | 500                   | 263.5        | 266                | 2.5        | 0.049           | 0.12   | 0            |
| J1 (-20 <del>1</del> 3 | 10/11/2022   | 300                    | 500                   |              |                    |            |                 |        |              |
|                        |              |                        |                       | 292.5        | 296.5              | 4          | 0.028           | 0.11   |              |
|                        |              |                        |                       | 300.5        | 306.5              | 6          | 0.031           | 0.19   |              |
|                        |              |                        |                       | 318          | 320                | 2          | 0.023           | 0.07   |              |
|                        |              |                        |                       | 365          | 368                | 3          | 0.026           | 0.08   |              |
|                        |              |                        |                       | 384.5        | 387                | 2.5        | 0.025           | 0.06   |              |
| BR-2044                | 10/18/2022   | 500                    | 500                   | 366          | 367                | 1          | 0.011           | TRACE  |              |
| BR-2045                | 10/18/2022   | 500                    | 500                   | 261.5        | 267                | 5.5        | 0.03            | 0.17   | 0            |
|                        |              |                        |                       | 278          | 280                | 2          | 0.025           | 0.05   |              |
|                        |              |                        |                       |              |                    |            |                 |        |              |
|                        |              |                        |                       | 297.5        | 298.5              | 1          | 0.04            | 0.04   |              |

TABLE 1. (CONT.) THOR DRILLING PRELIMINARY RESULTS

| Hole ID | Date Drilled | Total Depth<br>Drilled | Total Depth<br>Logged | Depth to Top | Depth to<br>Bottom | Thickness | Grade<br>%eU308 | GT    | Total Hole GT |
|---------|--------------|------------------------|-----------------------|--------------|--------------------|-----------|-----------------|-------|---------------|
| BR-2047 | 10/18/2022   | 500                    | 500                   | 274          | 277                | 3         | 0.023           | 0.07  | 0.4           |
|         |              |                        |                       | 292.5        | 298.5              | 6         | 0.032           | 0.19  |               |
|         |              |                        |                       | 322.5        | 326.5              | 4         | 0.032           | 0.13  |               |
|         |              |                        |                       | 403.5        | 404                | 0.5       | 0.02            | 0.01  |               |
| BR-2048 | 10/19/2022   | 500                    | 500                   | 331          | 333.5              | 2.5       | 0.027           | 0.07  | 0.52          |
|         |              |                        |                       | 335          | 335.5              | 0.5       | 0.021           | 0.01  |               |
|         |              |                        |                       | 356.5        | 357.5              | 1         | 0.024           | 0.02  |               |
|         |              |                        |                       | 439.5        | 443                | 3.5       | 0.024           | 0.08  |               |
|         |              |                        |                       | 452          | 461                | 9         | 0.033           | 0.3   |               |
|         |              |                        |                       | 470          | 472                | 2         | 0.022           | 0.04  |               |
| BR-2049 | 10/20/2022   | 500                    | 500                   | 304.5        | 306                | 1.5       | 0.029           | 0.04  | 0.09          |
|         |              |                        |                       | 336          | 336.5              | 0.5       | 0.025           | 0.01  |               |
|         |              |                        |                       | 485          | 486.5              | 1.5       | 0.027           | 0.04  |               |
| BR-2050 | 10/19/2022   | 500                    | 500                   | 208          | 214                | 6         | 0.034           | 0.2   | 1.02          |
|         |              |                        |                       | 216          | 224                | 8         | 0.048           | 0.38  |               |
|         |              |                        |                       | 243          | 254                | 11        | 0.039           | 0.43  |               |
|         |              |                        |                       | 265          | 265.5              | 0.5       | 0.022           | 0.01  |               |
| BR-2051 | 10/20/2022   | 500                    | 500                   | 214.5        | 215.5              | 1         | 0.023           | 0.02  | 0.64          |
|         |              |                        |                       | 246          | 250                | 4         | 0.022           | 0.09  |               |
|         |              |                        |                       | 256          | 257                | 1         | 0.021           | 0.02  |               |
| DD 44   |              |                        |                       | 283          | 294.5              | 11.5      | 0.044           | 0.51  | 35-3-7-3      |
| BR-2052 | 10/21/2022   | 500                    | 500                   | 331.5        | 335.5              | 4         | 0.038           | 0.15  | 0.15          |
| BR-2053 | 10/20/2022   | 500                    | 500                   | 349.5        | 350.5              | 1         | 0.025           | 0.03  | 0.11          |
|         |              |                        |                       | 468          | 471                | 3         | 0.028           | 0.08  |               |
| BR-2054 | 10/24/2022   | 520                    | 520                   | 123.5        | 124                | 0.5       | 0.021           | 0.01  | 0.16          |
|         |              |                        |                       | 239          | 239.5              | 0.5       | 0.02            | 0.01  |               |
|         |              |                        |                       | 430.5        | 433                | 2.5       | 0.024           | 0.06  |               |
|         |              |                        |                       | 437.5        | 440.5              | 3         | 0.025           | 0.08  |               |
| BR-2055 | 10/21/2022   | 500                    | 500                   | 214.5        | 218.5              | 4         | 0.021           | 0.08  | 0.08          |
| BR-2056 | 10/21/2022   | 500                    | 500                   | 286.5        | 290                | 3.5       | 0.044           | 0.15  | 0.8           |
|         |              |                        |                       | 303.5        | 308                | 4.5       | 0.046           | 0.21  |               |
|         |              |                        |                       | 309          | 311.5              | 2.5       | 0.026           | 0.07  |               |
|         |              |                        |                       | 314.5        | 323                | 8.5       | 0.036           | 0.31  |               |
|         |              |                        |                       | 460.5        | 463                | 2.5       | 0.023           | 0.06  |               |
| BR-2057 | 10/21/2022   | 500                    | 500                   | 398.5        | 403                | 4.5       | 0.026           | 0.12  | 0.35          |
|         |              |                        |                       | 404          | 404.5              | 0.5       | 0.021           | 0.01  |               |
|         |              |                        |                       | 415          | 416.5              | 1.5       | 0.023           | 0.04  |               |
|         |              |                        |                       | 465.5        | 466                | 0.5       | 0.021           | 0.01  |               |
|         |              |                        |                       | 469.5        | 475.5              | 6         | 0.029           | 0.17  |               |
| BR-2058 | 10/25/2022   | 500                    | 500                   | 140.5        | 144                | 3.5       | 0.055           | 0.19  | 0.2           |
|         |              |                        |                       | 443.5        | 444                | 0.5       | 0.021           | 0.01  |               |
| BR-2059 | 10/25/2022   | 500                    | 500                   | 278          | 279                | 1         |                 | TRACE |               |
| BR-2060 | 10/25/2022   | 500                    | 500                   | 311.5        | 313                | 1.5       | 0.027           | 0.04  | 0.75          |
|         |              |                        |                       | 314          | 319.5              | 5.5       | 0.034           | 0.19  |               |
|         |              |                        |                       | 341.5        | 353                | 11.5      | 0.045           | 0.52  |               |
| BR-2061 | 10/26/2022   | 500                    | 500                   | 469.5        | 471                | 1.5       | 0.024           | 0.04  | 0.04          |
| BR-2062 | 10/26/2022   | 520                    | 520                   | 315.5        | 318                | 2.5       | 0.048           | 0.12  | 0.18          |
|         |              |                        |                       | 458.5        | 460.5              | 2         | 0.028           | 0.06  |               |
| BR-2063 | 10/27/2022   | 300                    | 300                   | 182          | 184                | 2         | 0.043           | 0.09  | 0.25          |
|         |              |                        |                       | 188.5        | 190.5              | 2         | 0.023           | 0.05  |               |
|         |              |                        |                       | 192.5        | 196                | 3.5       | 0.032           | 0.11  |               |
| BR-2064 | 10/27/2022   | 300                    | 300                   | 186          | 194.5              | 8.5       | 0.056           | 0.48  | 0.69          |
|         |              |                        |                       | 210.5        | 216                | 5.5       | 0.023           | 0.13  |               |
|         |              |                        |                       | 217          | 218                | 1         | 0.021           | 0.02  |               |
|         |              |                        |                       | 250.5        | 253                | 2.5       | 0.023           | 0.06  |               |
| BR-2065 | 10/27/2022   | 300                    | 300                   | 143          | 145.5              | 2.5       | 0.024           | 0.06  | 0.07          |
|         |              |                        |                       | 146.5        | 147                | 0.5       | 0.022           | 0.01  |               |
| BR-2066 | 10/28/2022   | 300                    | 300                   | 116          | 123                | 7         | 0.046           | 0.32  | 0.64          |
|         |              |                        |                       | 167          | 176                | 9         | 0.036           | 0.32  |               |
| BR-2067 | 10/27/2022   | 300                    | 300                   | 119          | 124.5              | 5.5       | 0.022           | 0.12  | 0.14          |
|         |              |                        |                       | 154          | 155                | 1         | 0.021           | 0.02  |               |
| BR-2068 | 10/28/2022   | 300                    | 300                   | 119.5        | 120                | 0.5       | 0.021           | 0.01  | 0.15          |
|         |              |                        |                       | 121          | 123                | 2         | 0.027           | 0.05  |               |
|         |              |                        |                       | 144          | 145.5              | 1.5       | 0.024           | 0.04  |               |
|         |              |                        |                       | 147          | 149                | 2         | 0.023           | 0.05  |               |
| BR-2069 | 10/28/2022   | 320                    | 320                   | 142.5        | 151                | 8.5       | 0.024           | 0.2   | 0.2           |
| BR-2070 | 10/28/2022   | 300                    | 300                   | 119.5        | 122.5              | 3         | 0.041           | 0.12  | 0.12          |

**TABLE 2. THOR DRILL COLLAR LOCATIONS** 

| Hala ID | 1 -414   | I am mitard a |               | III-I-ID | 1 -4:4   | 1          | =1            |
|---------|----------|---------------|---------------|----------|----------|------------|---------------|
| Hole ID | Latitude |               | Elevation (m) | Hole ID  | Latitude |            | Elevation (m) |
| BR-2001 | 42.09032 | -107.62579    | 2106.59       | BR-2036  | 42.09708 | -107.62500 | 2109.70       |
| BR-2002 | 42.09135 | -107.62508    | 2101.55       | BR-2037  | 42.09681 |            | 2102.97       |
| BR-2003 | 42.09207 | -107.62469    | 2105.96       | BR-2038  |          | -107.62405 | 2104.20       |
| BR-2004 | 42.08897 | -107.62486    | 2094.59       | BR-2039  | 42.09818 |            | 2120.57       |
| BR-2005 | 42.08989 | -107.62401    | 2100.07       | BR-2040  | 42.09560 | -107.62507 | 2110.58       |
| BR-2006 | 42.09004 | -107.62286    | 2089.71       | BR-2041  | 42.10293 | -107.60713 | 2108.66       |
| BR-2007 | 42.09000 | -107.62265    | 2093.92       | BR-2042  | 42.10358 | -107.60716 | 2112.90       |
| BR-2008 | 42.08985 | -107.62263    | 2087.49       | BR-2043  | 42.10295 | -107.60679 | 2111.18       |
| BR-2009 | 42.09024 | -107.62207    | 2096.95       | BR-2044  | 42.09873 | -107.62492 | 2111.48       |
| BR-2010 | 42.09803 | -107.62210    | 2107.33       | BR-2045  | 42.10351 | -107.60683 | 2107.91       |
| BR-2011 | 42.09770 | -107.62188    | 2109.83       | BR-2046  | 42.09547 | -107.62477 | 2103.36       |
| BR-2012 | 42.09743 | -107.62186    | 2105.77       | BR-2047  | 42.10296 | -107.60645 | 2110.60       |
| BR-2013 | 42.09803 | -107.62342    | 2100.58       | BR-2048  | 42.10407 | -107.60749 | 2110.36       |
| BR-2014 | 42.09767 | -107.62342    | 2103.48       | BR-2049  | 42.10403 | -107.60600 | 2112.95       |
| BR-2015 | 42.09740 | -107.62341    | 2098.10       | BR-2050  | 42.09155 | -107.62538 | 2101.70       |
| BR-2016 | 42.10302 | -107.61934    | 2114.11       | BR-2051  | 42.09117 | -107.62482 | 2096.13       |
| BR-2017 | 42.10274 | -107.61008    | 2104.10       | BR-2052  | 42.09524 | -107.62453 | 2106.58       |
| BR-2018 | 42.10293 | -107.61471    | 2108.64       | BR-2053  | 42.10463 | -107.60747 | 2105.06       |
| BR-2019 | 42.09706 | -107.62185    | 2112.98       | BR-2054  | 42.10407 | -107.60822 | 2113.90       |
| BR-2020 | 42.10296 | -107.60059    | 2113.37       | BR-2055  | 42.09171 | -107.62573 | 2103.27       |
| BR-2021 | 42.09709 | -107.62343    | 2108.12       | BR-2056  | 42.10414 | -107.60673 | 2113.55       |
| BR-2022 | 42.11707 | -107.60062    | 2132.48       | BR-2057  | 42.09843 | -107.62041 | 2110.03       |
| BR-2023 | 42.10356 | -107.60781    | 2108.95       | BR-2058  | 42.10405 | -107.60790 | 2109.13       |
| BR-2024 | 42.10286 | -107.60924    | 2104.50       | BR-2059  | 42.09497 | -107.62180 | 2100.56       |
| BR-2025 | 42.09826 | -107.62206    | 2108.52       | BR-2060  | 42.10464 | -107.60676 | 2114.04       |
| BR-2026 | 42.09750 | -107.62045    | 2105.88       | BR-2061  | 42.09874 | -107.62038 | 2108.41       |
| BR-2027 | 42.10297 | -107.60886    | 2107.49       | BR-2062  | 42.10517 | -107.60656 | 2110.61       |
| BR-2028 | 42.10297 | -107.60812    | 2104.69       | BR-2063  | 42.08411 | -107.62590 | 2092.55       |
| BR-2029 | 42.09784 | -107.62046    | 2106.56       | BR-2064  | 42.08342 | -107.62717 | 2091.90       |
| BR-2030 | 42.10296 | -107.60771    | 2109.26       | BR-2065  | 42.08371 | -107.62561 | 2091.73       |
| BR-2031 | 42.09731 | -107.62047    | 2105.94       | BR-2066  | 42.07825 | -107.62876 | 2087.91       |
| BR-2032 | 42.10296 | -107.60739    | 2110.04       | BR-2067  | 42.07790 | -107.62822 | 2087.87       |
| BR-2033 | 42.10359 | -107.60810    | 2108.77       | BR-2068  | 42.07739 | -107.62776 | 2086.79       |
| BR-2034 | 42.10358 | -107.60756    | 2111.04       | BR-2069  | 42.08346 | -107.62542 | 2095.21       |
| BR-2035 | 42.09764 | -107.62499    | 2102.82       | BR-2070  | 42.07768 | -107.62797 | 2094.19       |

These results are very encouraging, with mineralisation encountered meeting expectations for potentially economic ISR uranium recovery. Drilling to date has confirmed that the historic data is an excellent guide for drilling.

Drilling has also shown that the geological and hydrogeological setting of the mineralisation appears to be conducive to ISR recovery with the main host sand appearing to be continuous in the area and the water table being over 100 feet above the main host sand. Drilling increased confidence that at least three separate roll fronts are present in the main host sand with additional sands positioned above and below the main sand unit. Drilling in the northern parts of Thor and the Section 29 state lease shows that the lower sands host roll front mineralisation within the claims.

Continued drilling at the Thor State Lease property (Section 29) has encountered mineralisation in the southern portion of the lease properties (**Figures 3 & 5**). Fourteen drill holes encountered mineralisation above the 0.2 GT target, with the best hole (BR-2041) hitting a total hole GT of 2.55. Correlation of mineralised zones between the holes resulted in two projected mineralisation trends of circa 830 feet in upper & lower sand complexes for a total of 1,667 feet of mineralised roll fronts.

The northern half of section 31 (**Figures 3 & 4**) delivered encouraging results from both the upper and lower sand units. Hole BR-2026 contained an interval of 18.5-foot thick 0.087% eU<sub>3</sub>O<sub>8</sub> average grade (GT 1.61) in a lower sand unit. Nearby hole BR-2038 contained a 19.5-foot interval of 0.052% eU<sub>3</sub>O<sub>8</sub> average grade (GT 1.01) in an upper sand unit (**Table 1**). 1,866 feet of trend was interpreted and projected in the upper sands while the lower sand brought 1,201 feet of projected trend length.

The additional projected trend length interpreted during the 70-hole program totalled 7,974 feet, increasing last years discovery of 17,640 feet to 25,614 feet of mineralized trend. Once additional interpretation of this data is completed, new exploration target areas are anticipated.

FIGURE 3. THOR PROSPECT U<sub>3</sub>0<sub>8</sub> DRILLING LOCATION MAP, GREAT DIVIDE BASIN, WYOMING USA.

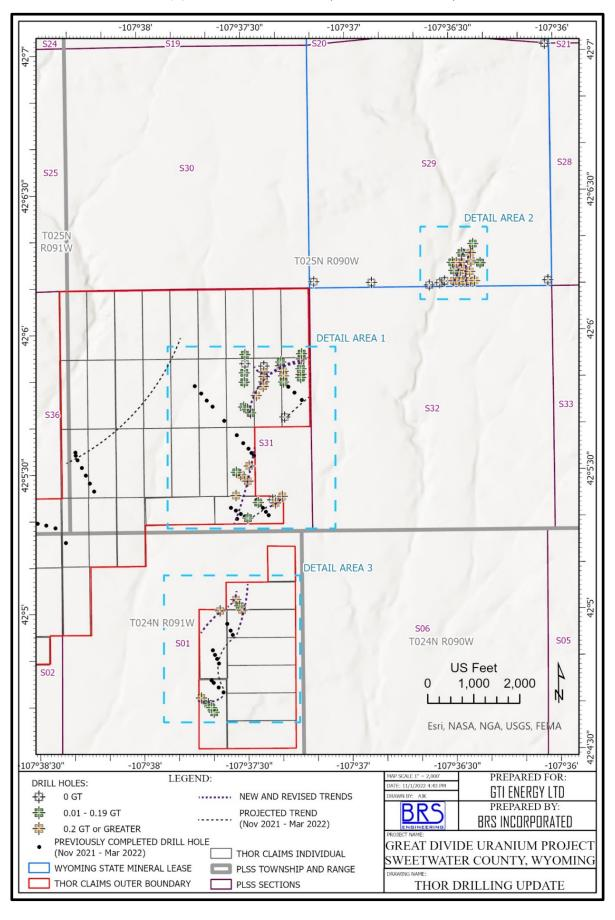


FIGURE 4. THOR PROSPECT U<sub>3</sub>0<sub>8</sub> DRILLING DETAIL MAP, GREAT DIVIDE BASIN, WYOMING USA.

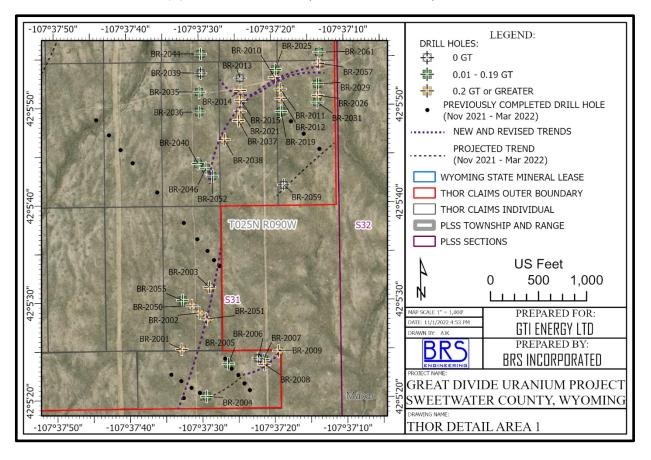
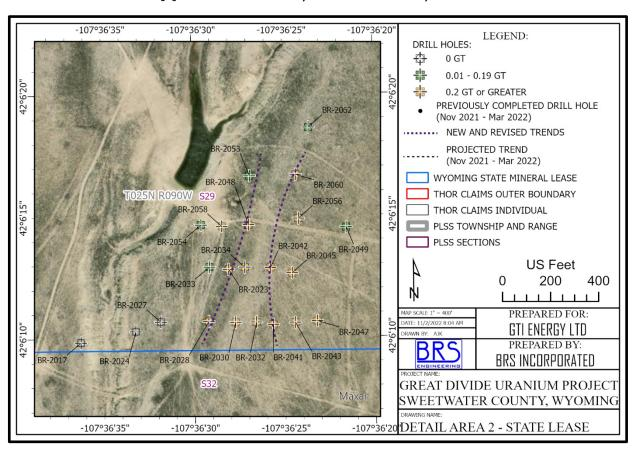


FIGURE 5. THOR PROSPECT U<sub>3</sub>0<sub>8</sub> DRILLING DETAIL MAP, GREAT DIVIDE BASIN, WYOMING USA.



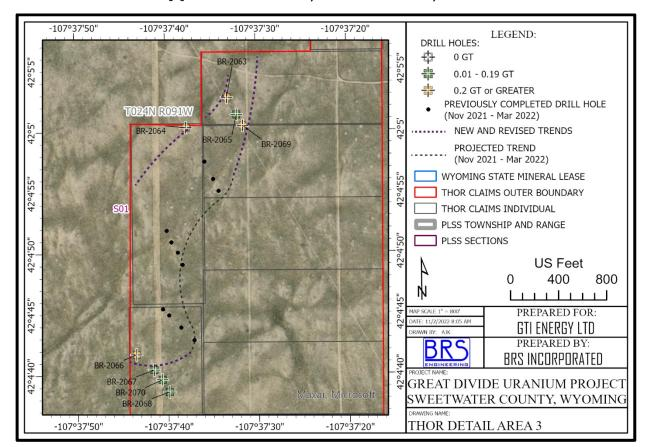


FIGURE 6. THOR PROSPECT U<sub>3</sub>0<sub>8</sub> DRILLING DETAIL MAP, GREAT DIVIDE BASIN, WYOMING USA.

GTI's exploration objective is to identify REDOX boundaries and potential host sands in addition to defining the depth, thickness, grade and width of mineralisation across the REDOX front. The Company is targeting mineralisation which is at least 50 feet (15 metres) below the water table. The drill program may also enable estimation of inferred mineral resources and/or an exploration target.

GTI hopes to continue to encounter mineralisation of similar tenor to that encountered at the nearby Lost Creek deposit and that otherwise meets typical economic cutoff criteria for sandstone hosted ISR uranium projects in Wyoming's Great Divide Basin e.g.:

- Grade greater than 0.02% (200 ppm) U<sub>3</sub>O<sub>8</sub>
- Grade x Thickness (GT) greater than 0.2 (10 ft @ 0.02 3 meters @ 200ppm U<sub>3</sub>O<sub>8</sub>)
- Width of mineralisation above cutoff nominal 50 feet (15 meters) and nominal GT of 0.4

UR Energy's Lost Creek ISR uranium deposit (**Figure 2**) reportedly contains a remaining 13Mlbs of  $U_3O_8$  at average grade of 0.048% e $U_3O_8$  (Measured & Indicated) at a cutoff Grade Thickness (GT) of 0.2.4

The drilling at Thor is now completed for the season with 70 completed drill holes. The drill rigs have now moved to the Odin claim group and commenced drilling operations. Once finished with Odin, the rigs will move to one of either the Loki, Teebo, or Wicket East claim groups (**Figure 2**).

<sup>&</sup>lt;sup>4</sup> https://www.ur-energy.com/news-media/press-releases/detail/169/ur-energy-issues-amended-preliminary-economic-assessment

FIGURE 7. MUD ROTARY DRILL RIG OPERATING, ODIN ISR URANIUM PROSPECT, GDB WYOMING



**DRILLING AT ODIN, LOKI & TEEBO** 

Odin & Teebo are adjacent to Uranium Energy Corp's (**UEC**) Antelope Project. Loki sits south of Antelope and north of URE's Lost Creek. Drilling of up to 45 holes (~42,500 ft) combined across all 3 prospects will explore ~5 miles of mineralised trends interpreted from historic information also used at Thor.

#### **DRILLING AT WICKET EAST**

Wicket East lies on the southern boundary of Ur-Energy's Lost Soldier Deposit (**Figure 2**). Drilling of up to 20 holes (~22,500 ft) at Wicket East seeks to explore a projected mineralised trend extending from the southern boundary of URE's Lost Soldier property for ~3 miles. This mineralised trend is interpreted from historic drilling information similar to that used at Thor.

### **CONCLUSION**

This season's drilling campaign has so far discovered an additional 7,974 feet of mineralised roll front trends within GTI's Thor project for a now enlarged total of 25,614 feet (4.85 miles). The Company expects that the full ~100,000-foot program will be concluded by the end of 2022 if weather conditions remain favourable. Further drilling results will be available in the coming weeks with final results, conclusions & recommendations for next steps to be developed during early 2023.

-Ends-

This ASX release was authorised by the Directors of GTI Energy Ltd. Bruce Lane, (Director), GTI Energy Ltd.

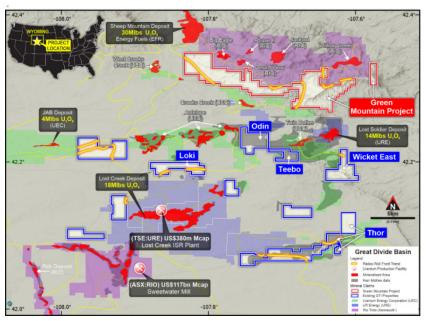
## **Competent Persons Statement**

The information in this announcement that relates to the Exploration Results is based on information compiled and fairly represents the exploration status of the project. Doug Beahm has reviewed the information and has approved the scientific and technical matters of this disclosure. Mr. Beahm is a Principal Engineer with BRS Engineering Inc. with over 45 years of experience in mineral exploration and project evaluation. Mr. Beahm is a Registered Member of the Society of Mining, Metallurgy and Exploration, and is a Professional Engineer (Wyoming, Utah, and Oregon) and a Professional Geologist (Wyoming). Mr Beahm has worked in uranium exploration, mining, and mine land reclamation in the Western US since 1975 and has sufficient experience relevant to the style of mineralisation and type of deposit under consideration and has reviewed the activity which has been undertaken, to qualify as a Competent Person as defined in the 2012 Edition of the Joint Ore Reserves Committee (JORC) Australasian Code for Reporting of exploration results, Mineral Resources and Ore Reserves. Mr Beahm provides his consent to the information provided.

#### GTI ENERGY LTD – PROJECT PORTFOLIO

#### GREAT DIVIDE BASIN/GREEN MOUNTAIN ISR URANIUM, WYOMING, USA

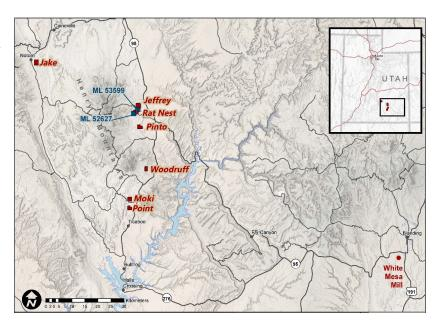
GTI Energy holds 100% of ~35,000 acres (~14,000 hectares) over several groups of strategically located and underexplored mineral lode claims (Claims) & 2 state leases (Leases), prospective for sandstone hosted uranium that is amenable to low cost. low environmental impact ISR mining. The properties are located in the Great Divide Basin (GDB) and at Green Mountain<sup>5</sup>, Wyoming, USA. The properties are located in proximity to UR-Energy's (URE) operating Lost Creek ISR Facility & Rio Tinto's (RIO) Sweetwater Mill & the GDB roll



front REDOX boundary. The Green Mountain Project contains a number of uranium mineralised roll fronts hosted in the Battle Springs formation near several major uranium deposits.

#### HENRY MOUNTAINS URANIUM/VANADIUM, UTAH, USA

The Company has ~1,800 hectares of land holdings in the Henry Mountains region of Utah, within Garfield & Wayne Counties. Exploration has focused on approximately 5kms of mineralised trend that extends between the Rat Nest & Jeffrey claim groups & includes the Section 36 state lease block. Uranium vanadium mineralisation in this location is generally shallow at 20-30m average depth. The region forms part of the Colorado Plateau. Sandstone hosted ores have been mined here since 1904 and the mining region has



produced over 17.5Mt @ 2,400ppm U<sub>3</sub>O<sub>8</sub> (92Mlbs U<sub>3</sub>O<sub>6</sub>) & 12,500ppm V<sub>2</sub>O<sub>5</sub> (482Mlbs V<sub>2</sub>O<sub>5</sub>)<sup>6</sup>.

https://www.asx.com.au/asxpdf/20220406/pdf/457rgrxcdh0v8p.pdf
 Geology and recognition criteria uranium deposits of the salt wash types, Colorado Plateau Province, Union Carbine Corp, 1981, page 33

# 1. JORC CODE, 2012 EDITION – TABLE 1 REPORT TEMPLATE

# 1.1 Section 1 Sampling Techniques and Data

(Criteria in this section apply to all succeeding sections.)

| Criteria                 | JORC Code explanation                                                                                                                                                                                                                                                                                                                                                                                                                                                                                                                                                                                                                                                                                                                                                                                                                                                                                                                                                                                                                                                                           | Commentary                                                                                                                                                                                                                                                                                                                                                                                                                                                                                                                                                                                                                                                                         |
|--------------------------|-------------------------------------------------------------------------------------------------------------------------------------------------------------------------------------------------------------------------------------------------------------------------------------------------------------------------------------------------------------------------------------------------------------------------------------------------------------------------------------------------------------------------------------------------------------------------------------------------------------------------------------------------------------------------------------------------------------------------------------------------------------------------------------------------------------------------------------------------------------------------------------------------------------------------------------------------------------------------------------------------------------------------------------------------------------------------------------------------|------------------------------------------------------------------------------------------------------------------------------------------------------------------------------------------------------------------------------------------------------------------------------------------------------------------------------------------------------------------------------------------------------------------------------------------------------------------------------------------------------------------------------------------------------------------------------------------------------------------------------------------------------------------------------------|
| Sampling<br>techniques   | <ul> <li>Nature and quality of sampling (eg cut channels, random chips, or specific specialised industry standard measurement tools appropriate to the minerals under investigation, such as down hole gamma sondes, or handheld XRF instruments, etc). These examples should not be taken as limiting the broad meaning of sampling.</li> <li>Include reference to measures taken to ensure sample representivity &amp; the appropriate calibration of any measurement tools or systems used.</li> <li>Aspects of the determination of mineralisation that are Material to the Public Report.</li> <li>In cases where 'industry standard' work has been done this would be relatively simple (eg 'reverse circulation drilling was used to obtain 1 m samples from which 3 kg was pulverised to produce a 30 g charge for fire assay'). In other cases more explanation may be required, such as where there is coarse gold that has inherent sampling problems. Unusual commodities or mineralisation types (eg submarine nodules) may warrant disclosure of detailed information.</li> </ul> | <ul> <li>Downhole instruments were utilized to measure natural gamma emission from the rock formation.</li> <li>Natural gamma data from a calibrated sonde was utilized to calculate eU<sub>3</sub>O<sub>8</sub> grades.</li> <li>Geophysical logging was completed by Hawkins CBM Logging of Wyoming, utilising a recently calibrated gamma ray sonde for measurement of naturally occurring radioactivity (total gamma).</li> <li>Prior to deployment in the field, the sonde was calibrated at the U.S. Department of Energy uranium logging Test pits located in Casper, Wyoming, for the known range and uranium grades present at the Great divide Basin project.</li> </ul> |
| Drilling<br>techniques   | <ul> <li>Drill type (eg core, reverse circulation, open-hole hammer, rotary air<br/>blast, auger, Bangka, sonic, etc) and details (eg core diameter, triple<br/>or standard tube, depth of diamond tails, face-sampling bit or other<br/>type, whether core is oriented and if so, by what method, etc).</li> </ul>                                                                                                                                                                                                                                                                                                                                                                                                                                                                                                                                                                                                                                                                                                                                                                             | <ul> <li>70 rotary drill holes have been completed to date.</li> <li>The drill program is continuing.</li> <li>All holes were vertical and 4-5.5 inches in diameter.</li> </ul>                                                                                                                                                                                                                                                                                                                                                                                                                                                                                                    |
| Drill sample<br>recovery | <ul> <li>Method of recording and assessing core and chip sample recoveries and results assessed.</li> <li>Measures taken to maximise sample recovery and ensure representative nature of the samples.</li> <li>Whether a relationship exists between sample recovery and grade and whether sample bias may have occurred due to preferential loss/gain of fine/coarse material.</li> </ul>                                                                                                                                                                                                                                                                                                                                                                                                                                                                                                                                                                                                                                                                                                      | <ul> <li>Where practical rotary samples were collected for possible assay</li> <li>Samples were taken at 5-foot increments for lithological logging and have been preserved for future reference.</li> </ul>                                                                                                                                                                                                                                                                                                                                                                                                                                                                       |

| Criteria                                               | JORC Code explanation                                                                                                                                                                                                                                                                                                                                                                                                                                                                                                                                                                                                                | Commentary                                                                                                                                                                                                                                                                                                                                                                                                                                                                                                                                                                                                                                                                                                                                                                                        |
|--------------------------------------------------------|--------------------------------------------------------------------------------------------------------------------------------------------------------------------------------------------------------------------------------------------------------------------------------------------------------------------------------------------------------------------------------------------------------------------------------------------------------------------------------------------------------------------------------------------------------------------------------------------------------------------------------------|---------------------------------------------------------------------------------------------------------------------------------------------------------------------------------------------------------------------------------------------------------------------------------------------------------------------------------------------------------------------------------------------------------------------------------------------------------------------------------------------------------------------------------------------------------------------------------------------------------------------------------------------------------------------------------------------------------------------------------------------------------------------------------------------------|
| Logging Sub-sampling                                   | <ul> <li>Whether core and chip samples have been geologically and geotechnically logged to a level of detail to support appropriate Mineral Resource estimation, mining studies &amp; metallurgical studies.</li> <li>Whether logging is qualitative or quantitative in nature. Core (or costean, channel, etc) photography.</li> <li>The total length and percentage of the relevant intersections logged.</li> <li>If core, whether cut or sawn &amp; whether quarter, half or all core taken.</li> </ul>                                                                                                                          | <ul> <li>Lithologic logging of all drill holes was completed by geologists under the direction of the CP.</li> <li>Geophysical logging provided qualitative analyses of radiometric equivalent uranium thickness and grade.</li> <li>No core was taken.</li> </ul>                                                                                                                                                                                                                                                                                                                                                                                                                                                                                                                                |
| techniques<br>and sample<br>preparation                | <ul> <li>If non-core, whether riffled, tube sampled, rotary split, etc and whether sampled wet or dry.</li> <li>For all sample types, the nature, quality and appropriateness of the sample preparation technique.</li> <li>Quality control procedures adopted for all sub-sampling stages to maximise representivity of samples.</li> <li>Measures taken to ensure that the sampling is representative of the in situ material collected, including for instance results for field duplicate/second-half sampling.</li> <li>Whether sample sizes are appropriate to the grain size of the material being sampled.</li> </ul>        | Rotary samples were collected for lithological identification.                                                                                                                                                                                                                                                                                                                                                                                                                                                                                                                                                                                                                                                                                                                                    |
| Quality of<br>assay data<br>and<br>laboratory<br>tests | <ul> <li>The nature, quality and appropriateness of the assaying and laboratory procedures used and whether the technique is considered partial or total.</li> <li>For geophysical tools, spectrometers, handheld XRF instruments, etc, the parameters used in determining the analysis including instrument make and model, reading times, calibrations factors applied and their derivation, etc.</li> <li>Nature of quality control procedures adopted (eg standards, blanks, duplicates, external laboratory checks) and whether acceptable levels of accuracy (ie lack of bias) and precision have been established.</li> </ul> | <ul> <li>The data was limited to eU<sub>3</sub>O<sub>8</sub> calculations based on data supplied by a calibrated downhole gamma sonde.</li> <li>Natural gamma data from a calibrated sonde was utilized to calculate eU<sub>3</sub>O<sub>8</sub> grades.</li> <li>Geophysical logging was completed by Hawkins CBM Logging of Wyoming, utilising a recently calibrated gamma ray sonde for measurement of naturally occurring radioactivity (total gamma).</li> <li>Prior to deployment in the field, the sonde was calibrated at the U.S. Department of Energy uranium logging Test pits located in Casper, Wyoming.</li> <li>eU<sub>3</sub>O<sub>8</sub> grade is considered to be an equivalent assay value</li> <li>Rotary samples were collected for lithological identification.</li> </ul> |
| Verification of sampling and assaying                  | <ul> <li>The verification of significant intersections by either independent or alternative company personnel.</li> <li>The use of twinned holes.</li> <li>Documentation of primary data, data entry procedures, data verification, data storage (physical and electronic) protocols.</li> </ul>                                                                                                                                                                                                                                                                                                                                     | <ul> <li>All data was reviewed by the CP.</li> <li>No adjustments made to the raw gamma data, or to the calculated eU<sub>3</sub>O<sub>8</sub> values outside of standard industry methods.</li> </ul>                                                                                                                                                                                                                                                                                                                                                                                                                                                                                                                                                                                            |

| Criteria                                                            | JORC Code explanation                                                                                                                                                                                                                                                                                                                                                                              | Commentary                                                                                                                                                                                                                                                                                                                                                                  |
|---------------------------------------------------------------------|----------------------------------------------------------------------------------------------------------------------------------------------------------------------------------------------------------------------------------------------------------------------------------------------------------------------------------------------------------------------------------------------------|-----------------------------------------------------------------------------------------------------------------------------------------------------------------------------------------------------------------------------------------------------------------------------------------------------------------------------------------------------------------------------|
|                                                                     | Discuss any adjustment to assay data.                                                                                                                                                                                                                                                                                                                                                              |                                                                                                                                                                                                                                                                                                                                                                             |
| Location of<br>data points                                          | <ul> <li>Accuracy and quality of surveys used to locate drill holes (collar and down-hole surveys), trenches, mine workings and other locations used in Mineral Resource estimation.</li> <li>Specification of the grid system used.</li> <li>Quality and adequacy of topographic control.</li> </ul>                                                                                              | <ul> <li>Existing drill holes were surveyed with a Trimble Geo XT GPS, with +/- 0.3m accuracy for northing and easting.</li> <li>Topographic Control (elevation) is from GPS. Accuracy +/- 0.5m</li> <li>Drill hole locations are shown on Figure 3, 4 and 5.</li> <li>Location data was collected in latitude and longitude as well as State Plane coordinates.</li> </ul> |
| Data spacing<br>and<br>distribution                                 | <ul> <li>Data spacing for reporting of Exploration Results.</li> <li>Whether the data spacing and distribution is sufficient to establish the degree of geological and grade continuity appropriate for the Mineral Resource and Ore Reserve estimation procedure(s) and classifications applied.</li> <li>Whether sample compositing has been applied.</li> </ul>                                 | <ul> <li>Spatial distribution of drill holes was planned to identify the REDOX boundaries indicated by historical data.</li> <li>Downhole gamma logging data was interpreted on 6-inch (0.15m) intervals following standard uranium industry practice in the U.S.</li> </ul>                                                                                                |
| Orientation of<br>data in<br>relation to<br>geological<br>structure | <ul> <li>Whether the orientation of sampling achieves unbiased sampling of possible structures and the extent to which this is known, considering the deposit type.</li> <li>If the relationship between the drilling orientation and the orientation of key mineralised structures is considered to have introduced a sampling bias, this should be assessed and reported if material.</li> </ul> | No bias was imparted on the downhole data collected. Mineralisation is generally flat-laying and completed drill holes were vertical.                                                                                                                                                                                                                                       |
| Sample<br>security                                                  | The measures taken to ensure sample security.                                                                                                                                                                                                                                                                                                                                                      | <ul> <li>Geophysical logging data was provided electronically and was<br/>provided to GTI and is stored on BRS' local data server which has<br/>internal backup and offsite storage protocols in place.</li> </ul>                                                                                                                                                          |
| Audits or<br>reviews                                                | The results of any audits or reviews of sampling techniques and data.                                                                                                                                                                                                                                                                                                                              | <ul> <li>No audits or reviews have been undertaken on the downhole geophysical survey data.</li> <li>The calibration data &amp; methods were reviewed &amp; verified by the CP.</li> </ul>                                                                                                                                                                                  |

# 1.2 Section 2 Reporting of Exploration Results

(Criteria listed in the preceding section also apply to this section.)

| Criteria                                         | JORC Code explanation                                                                                                                                                                                                                                                                                                                                                                                                                                                                                                                                                                                                                                                                                                                               | Commentary                                                                                                                                                                                                                                                                                                                                                                                                                                                                                                          |
|--------------------------------------------------|-----------------------------------------------------------------------------------------------------------------------------------------------------------------------------------------------------------------------------------------------------------------------------------------------------------------------------------------------------------------------------------------------------------------------------------------------------------------------------------------------------------------------------------------------------------------------------------------------------------------------------------------------------------------------------------------------------------------------------------------------------|---------------------------------------------------------------------------------------------------------------------------------------------------------------------------------------------------------------------------------------------------------------------------------------------------------------------------------------------------------------------------------------------------------------------------------------------------------------------------------------------------------------------|
| Mineral<br>tenement and<br>land tenure<br>status | <ul> <li>Type, reference name/number, location and ownership including agreements or material issues with third parties such as joint ventures, partnerships, overriding royalties, native title interests, historical sites, wilderness or national park and environmental settings.</li> <li>The security of the tenure held at the time of reporting along with any known impediments to obtaining a licence to operate in the area.</li> </ul>                                                                                                                                                                                                                                                                                                  | <ul> <li>The Great divide Basin Project is located on unpatented mining lode claims. The Thor portion of the project is shown on figure 1.</li> <li>The mining claims will remain valid so lang as annual assessment and recordation payments are made.</li> </ul>                                                                                                                                                                                                                                                  |
| Exploration done by other parties                | Acknowledgment and appraisal of exploration by other parties.                                                                                                                                                                                                                                                                                                                                                                                                                                                                                                                                                                                                                                                                                       | <ul> <li>Exploration for uranium occurred until the late 1970s to early 1980s.</li> <li>Limited information and/or data is available from these activities.</li> </ul>                                                                                                                                                                                                                                                                                                                                              |
| Geology                                          | Deposit type, geological setting and style of mineralisation.                                                                                                                                                                                                                                                                                                                                                                                                                                                                                                                                                                                                                                                                                       | <ul> <li>Uranium deposits associated with fluvial channels and reducing<br/>environments within fluvial sandstones. (sandstone-type roll-front<br/>uranium deposits).</li> </ul>                                                                                                                                                                                                                                                                                                                                    |
| Drill hole<br>Information                        | <ul> <li>A summary of all information material to the understanding of the exploration results including a tabulation of the following information for all Material drill holes:         <ul> <li>easting and northing of the drill hole collar</li> <li>elevation or RL (Reduced Level – elevation above sea level in metres) of the drill hole collar</li> <li>dip and azimuth of the hole</li> <li>down hole length and interception depth</li> <li>hole length.</li> </ul> </li> <li>If the exclusion of this information is justified on the basis that the information is not Material and this exclusion does not detract from the understanding of the report, the Competent Person should clearly explain why this is the case.</li> </ul> | • The location of all existing drill holes are reported in Table 2 and presented in Figures 3, 4, 5, and 6. All drill holes are vertical, with measured thicknesses interpreted to equal true thicknesses. All drill holes were approximately 15 cm in diameter. Tables 1 provides the depth, thickness, and equivalent grade of uranium summarized by intercepts data 0.02%eU <sub>3</sub> O <sub>8</sub> cut off. Radiometric data is available in the standard US one half foot (6 inches or 15 cm) thicknesses. |
| Data<br>aggregation<br>methods                   | <ul> <li>In reporting Exploration Results, weighting averaging techniques, maximum and/or minimum grade truncations (eg cutting of high grades) and cut-off grades are usually Material and should be stated.</li> <li>Where aggregate intercepts incorporate short lengths of high grade results and longer lengths of low grade results, the procedure used for such aggregation should be stated and some typical examples of such aggregations should be shown in detail.</li> </ul>                                                                                                                                                                                                                                                            | <ul> <li>eU<sub>3</sub>O<sub>8</sub> grades were interpreted on 6-inch (15 cm) intervals following standard uranium industry practice in the U.S.</li> <li>No eU<sub>3</sub>O<sub>8</sub> grade calculations were reported for gamma intercepts below 0.02% eU<sub>3</sub>O<sub>8</sub>.</li> </ul>                                                                                                                                                                                                                 |

| Criteria                                                                        | JC | DRC Code explanation                                                                                                                                                                                                                                                                                                                                                                  | Commentary                                                                                                                                                                                                                                                                                      |
|---------------------------------------------------------------------------------|----|---------------------------------------------------------------------------------------------------------------------------------------------------------------------------------------------------------------------------------------------------------------------------------------------------------------------------------------------------------------------------------------|-------------------------------------------------------------------------------------------------------------------------------------------------------------------------------------------------------------------------------------------------------------------------------------------------|
|                                                                                 | •  | The assumptions used for any reporting of metal equivalent values should be clearly stated.                                                                                                                                                                                                                                                                                           |                                                                                                                                                                                                                                                                                                 |
| Relationship<br>between<br>mineralisation<br>widths and<br>intercept<br>lengths | •  | These relationships are particularly important in the reporting of Exploration Results.  If the geometry of the mineralisation with respect to the drill hole angle is known, its nature should be reported.  If it is not known and only the down hole lengths are reported, there should be a clear statement to this effect (eg 'down hole length, true width not known').         | <ul> <li>All drill holes were vertical.</li> <li>Mineralisation within the district is controlled in part by sedimentary bedding features within a relatively flat lying depositional unit.</li> <li>Downhole lengths (intercepts) are believed to accurately represent true widths.</li> </ul> |
| Diagrams                                                                        | •  | Appropriate maps and sections (with scales) and tabulations of intercepts should be included for any significant discovery being reported These should include, but not be limited to a plan view of drill hole collar locations and appropriate sectional views.                                                                                                                     | <ul> <li>Gamma logging results (eU<sub>3</sub>O<sub>8</sub> grades) are discussed and reported<br/>in the text. eU<sub>3</sub>O<sub>8</sub> grades are reported on Tables 1 with drill hole<br/>locations presented in Table 2 and Figures 3, 4, and 5.</li> </ul>                              |
| Balanced<br>reporting                                                           | •  | Where comprehensive reporting of all Exploration Results is not practicable, representative reporting of both low and high grades and/or widths should be practiced to avoid misleading reporting of Exploration Results.                                                                                                                                                             | All available results have been reported                                                                                                                                                                                                                                                        |
| Other<br>substantive<br>exploration<br>data                                     | •  | Other exploration data, if meaningful and material, should be reported including (but not limited to): geological observations; geophysical survey results; geochemical survey results; bulk samples – size and method of treatment; metallurgical test results; bulk density, groundwater, geotechnical and rock characteristics; potential deleterious or contaminating substances. | All available results have been reported                                                                                                                                                                                                                                                        |
| Further work                                                                    | •  | The nature and scale of planned further work (e.g. tests for lateral extensions or depth extensions or large-scale step-out drilling).  Diagrams clearly highlighting the areas of possible extensions, including the main geological interpretations and future drilling areas, provided this information is not commercially sensitive.                                             | <ul> <li>Planning of further work at the Thor prospect area is pending<br/>evaluation of data from this most recent drilling campaign.</li> </ul>                                                                                                                                               |